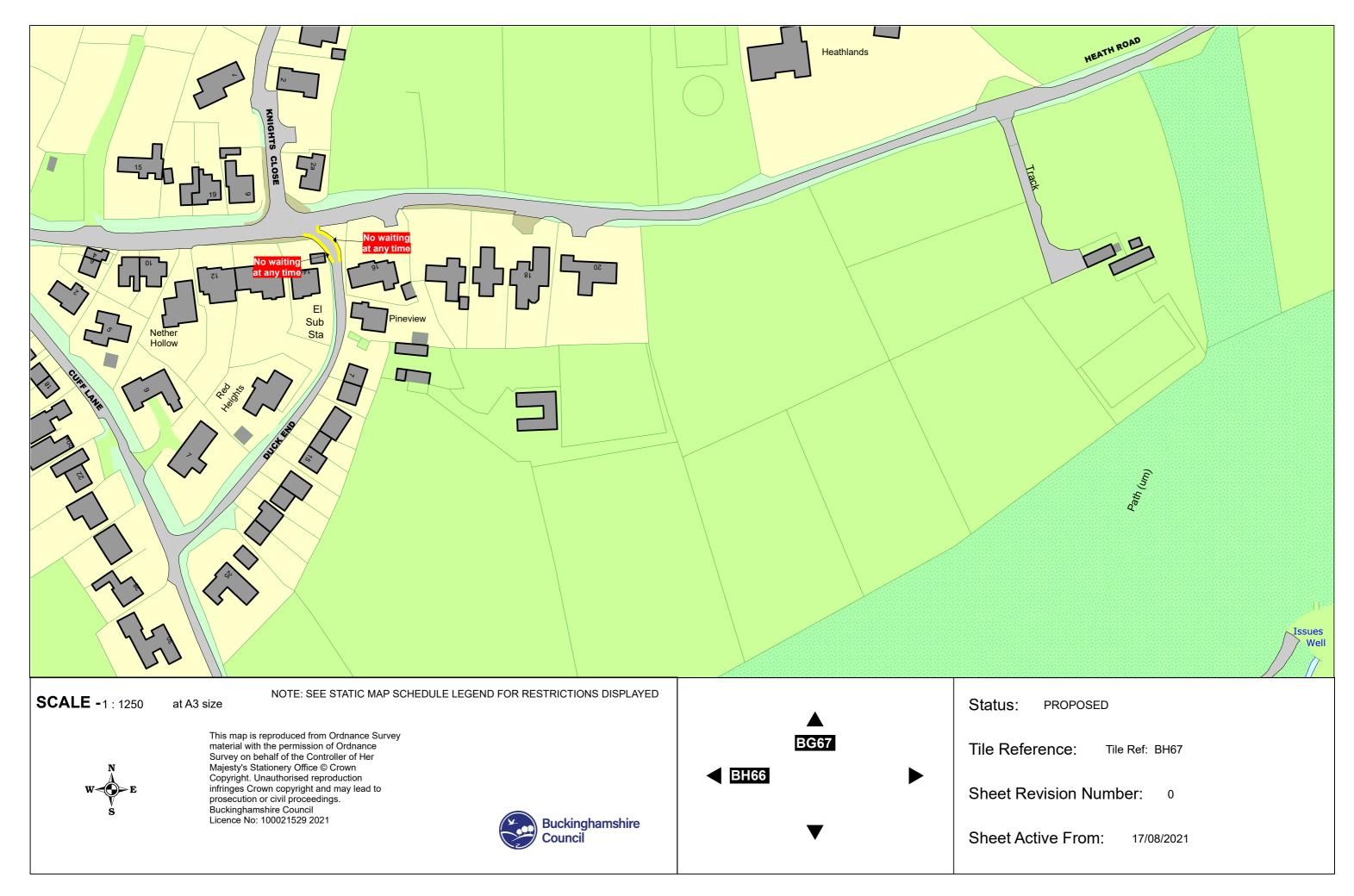
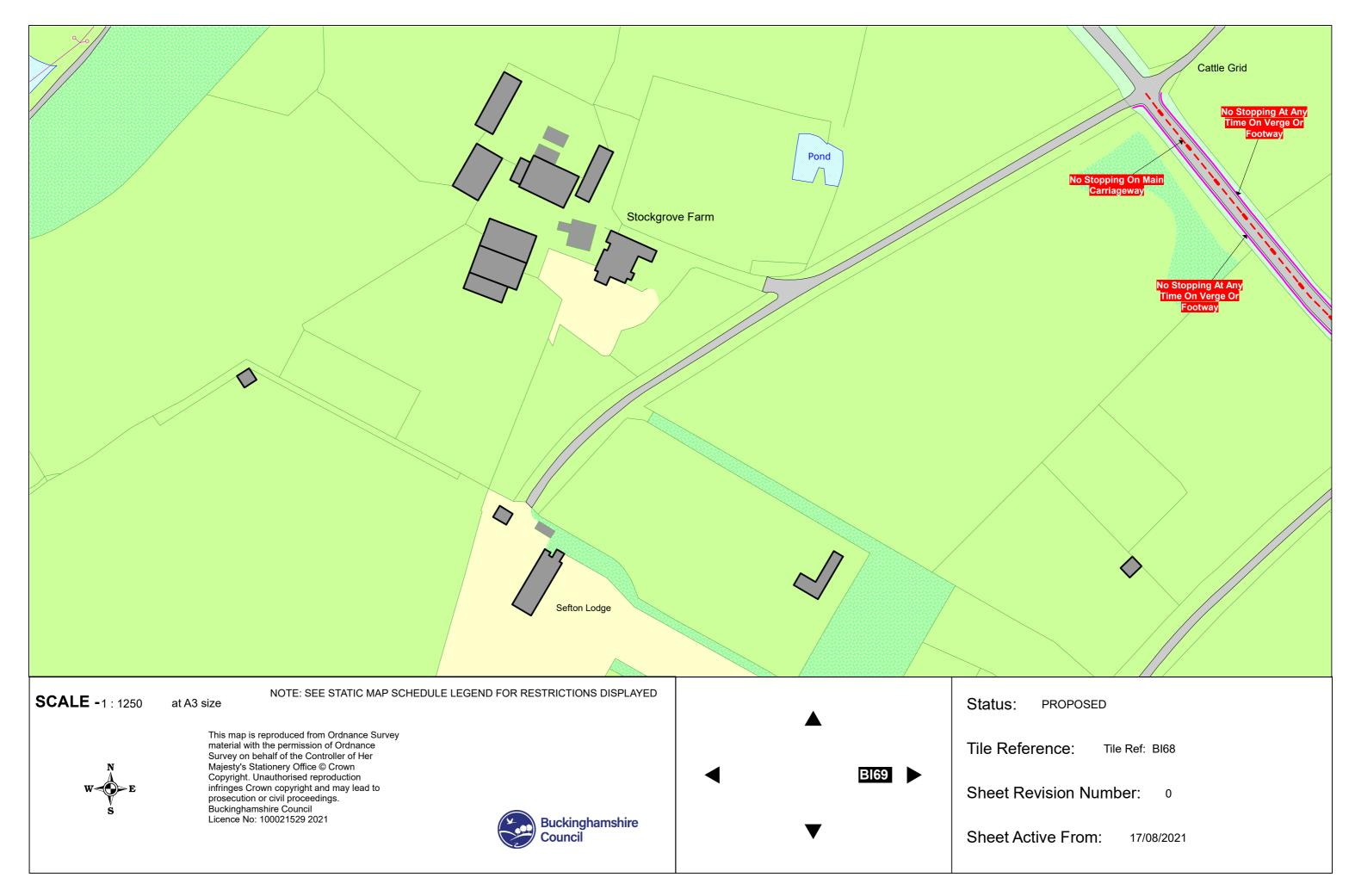
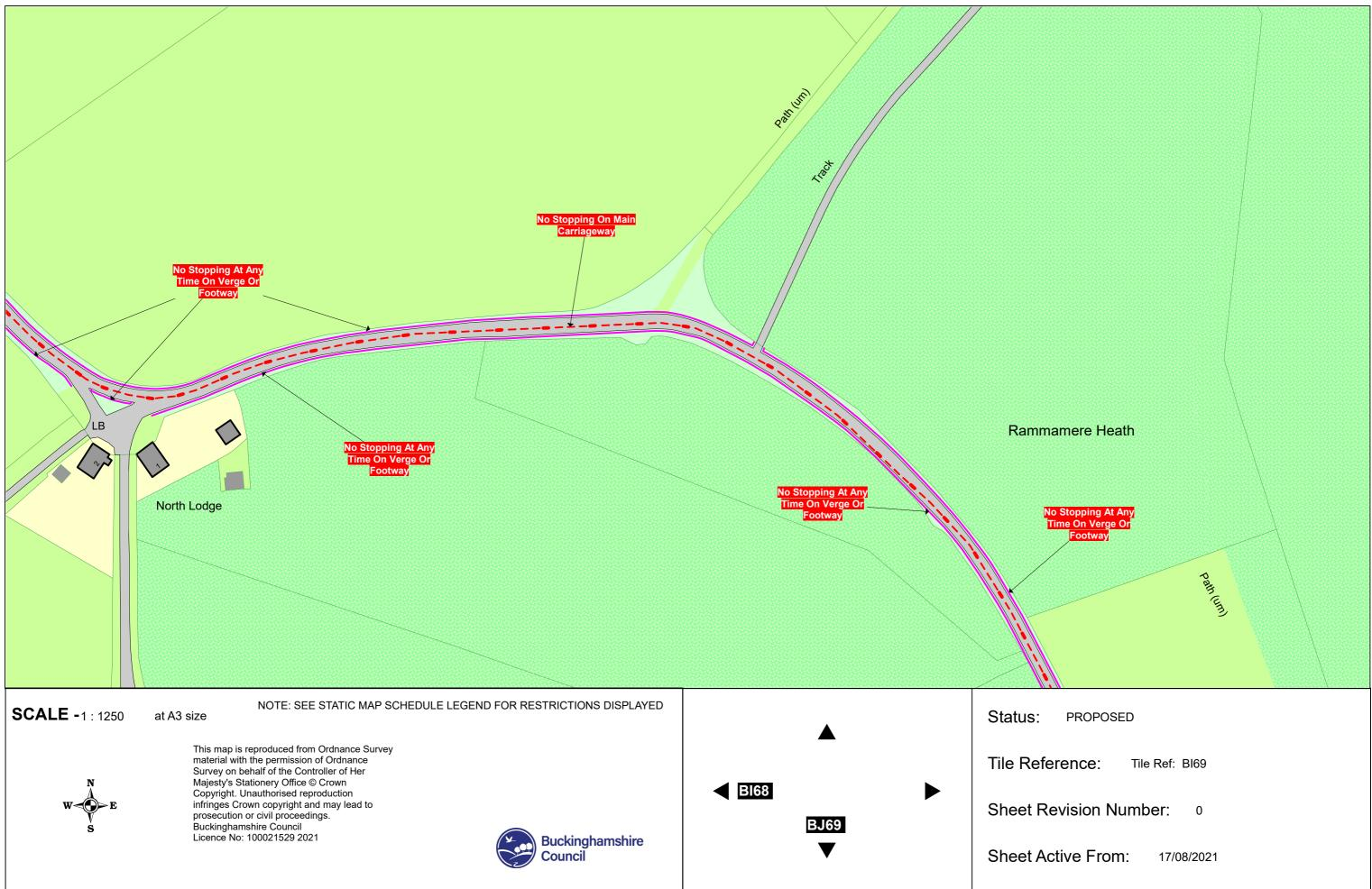
Collects Pond Ponc $\langle g \rangle$ Ivy House The Old Red Lion (PH) Holly House Grange Stockwood 6a House \square The IVYLAN Green ,∾ L LANE STOKE **Broomhill House** Broomhill House Lodge ۲9 Orchard Hous Fossey's Yew Tree House NOTE: SEE STATIC MAP SCHEDULE LEGEND FOR RESTRICTIONS DISPLAYED **SCALE -**1 : 1250 at A3 size Status: PROPOSED This map is reproduced from Ordnance Survey **BG66** material with the permission of Ordnance Tile Reference: Tile Ref: BH66 Survey on behalf of the Controller of Her Majesty's Stationery Office © Crown BH67 Copyright. Unauthorised reproduction infringes Crown copyright and may lead to prosecution or civil proceedings. Buckinghamshire Council Licence No: 100021529 2021 Sheet Revision Number: 0 BI66 Buckinghamshire ▼ Sheet Active From: Council 17/08/2021

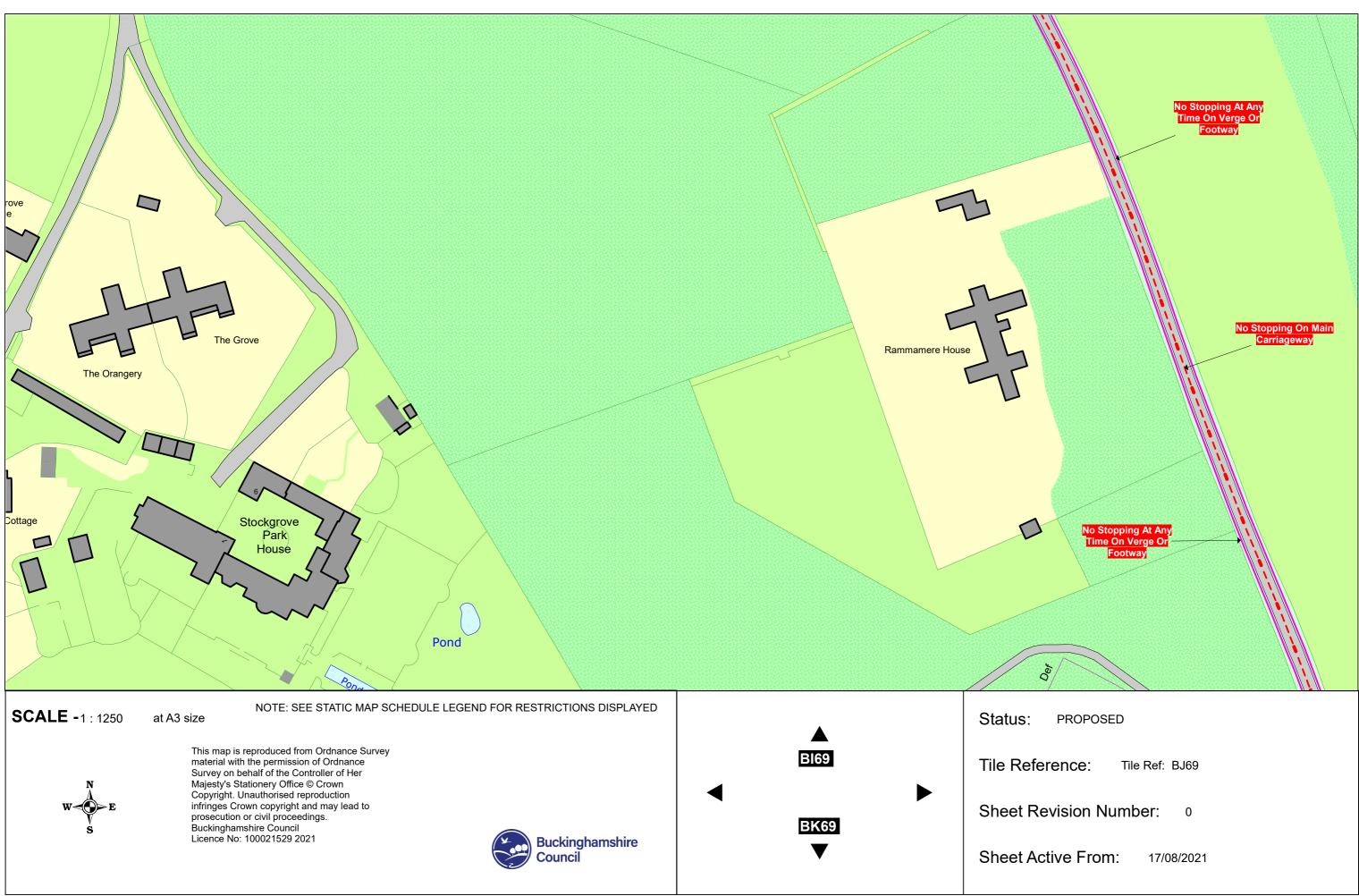


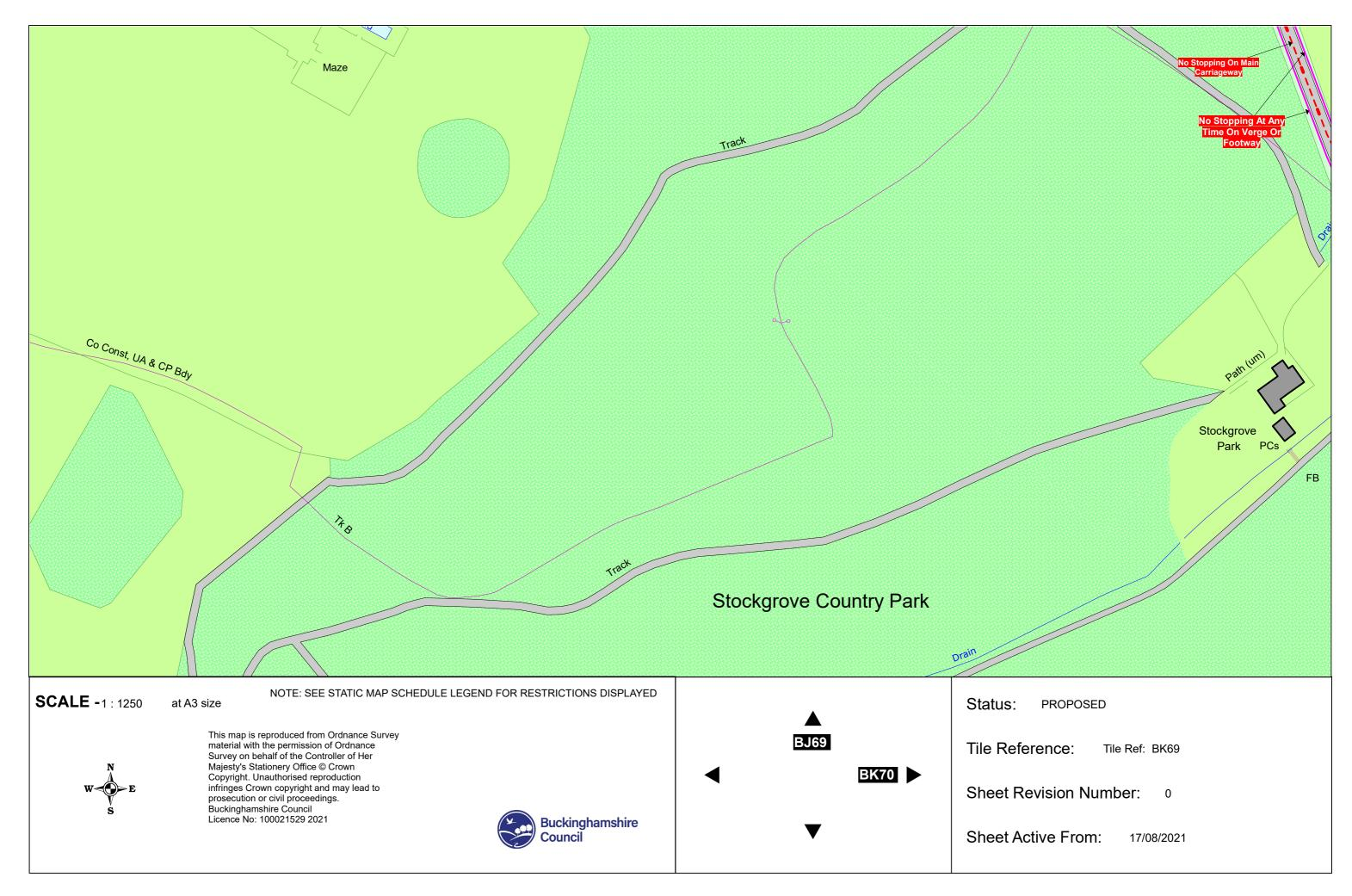


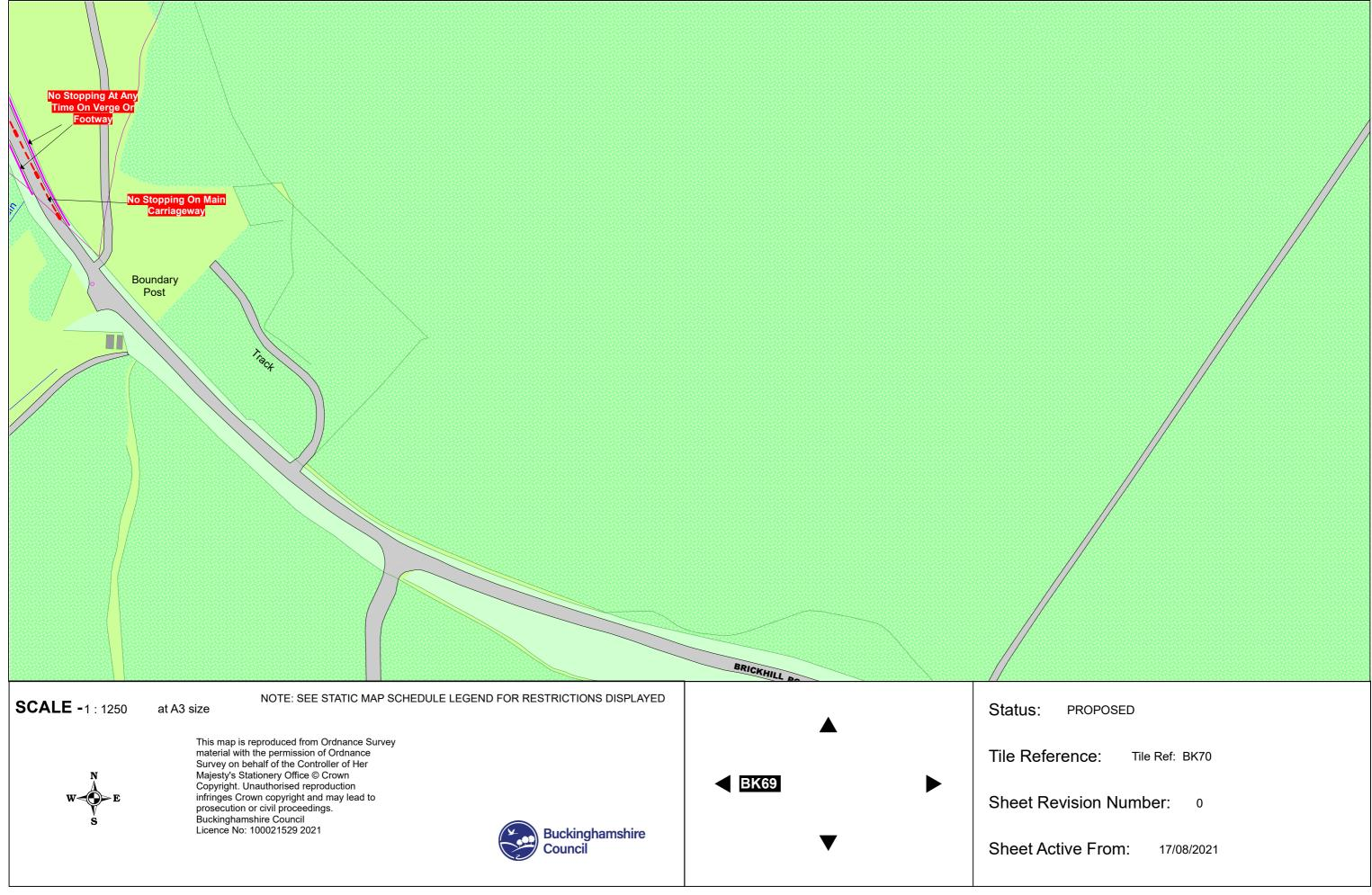


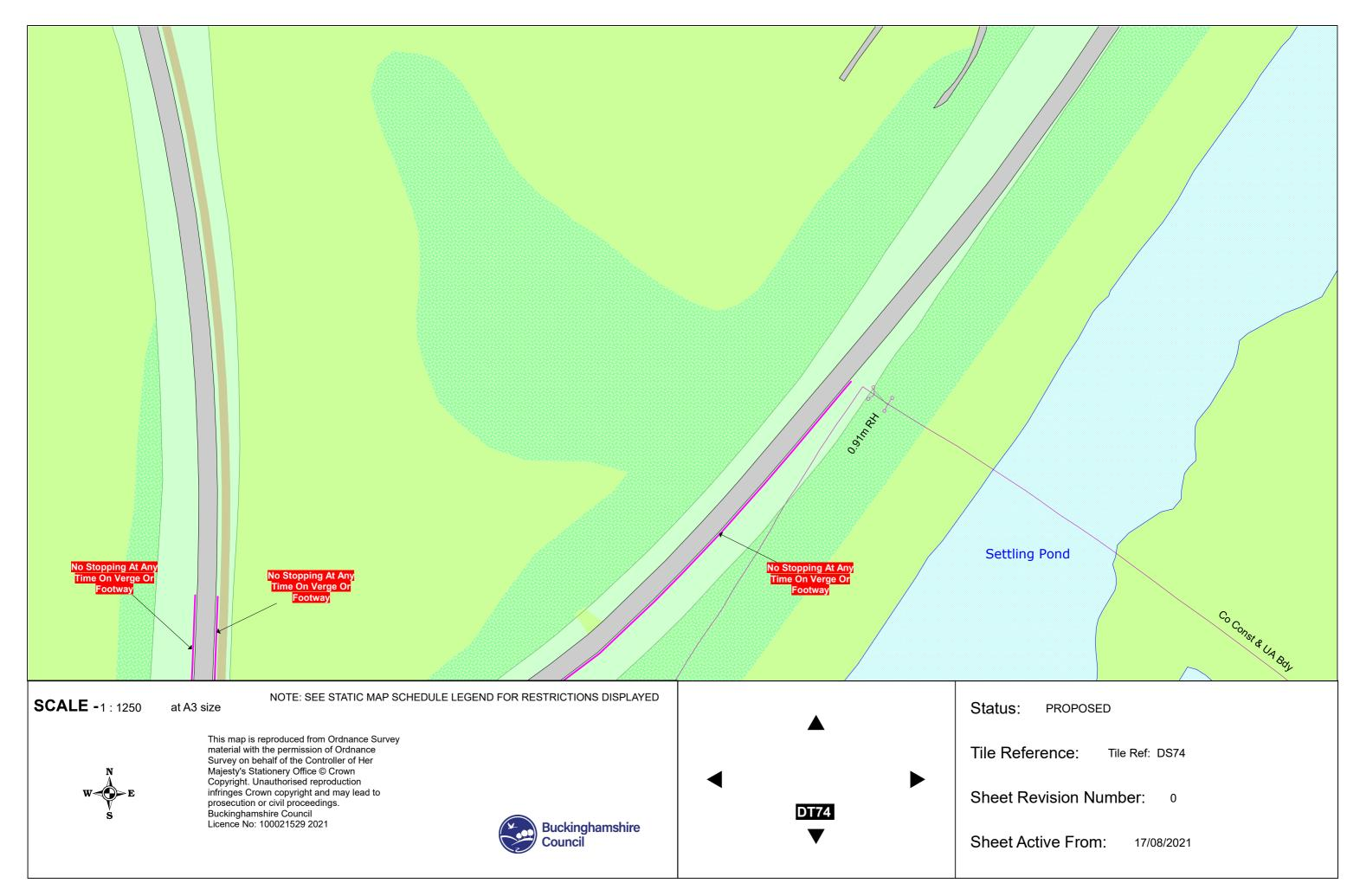




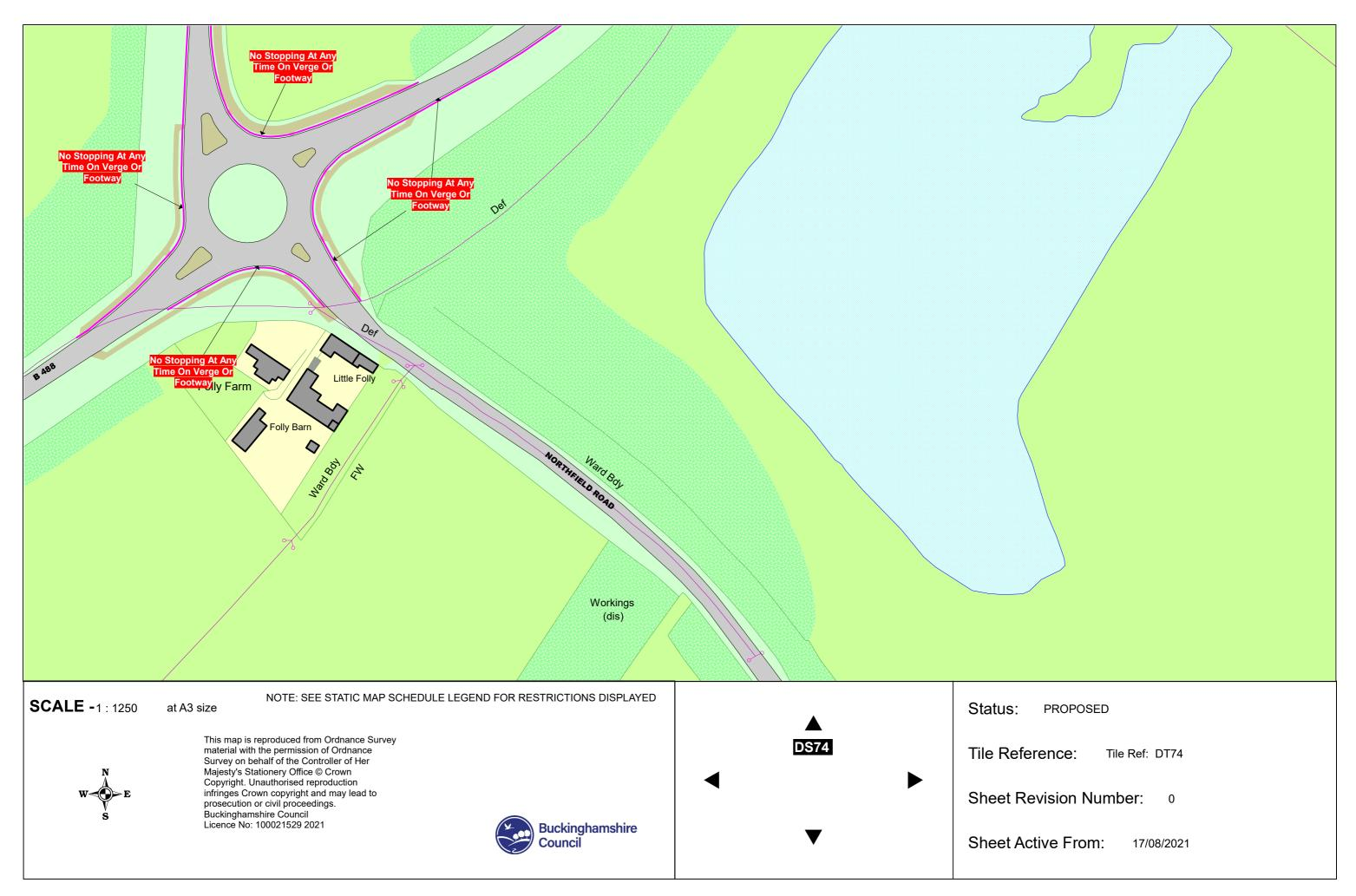


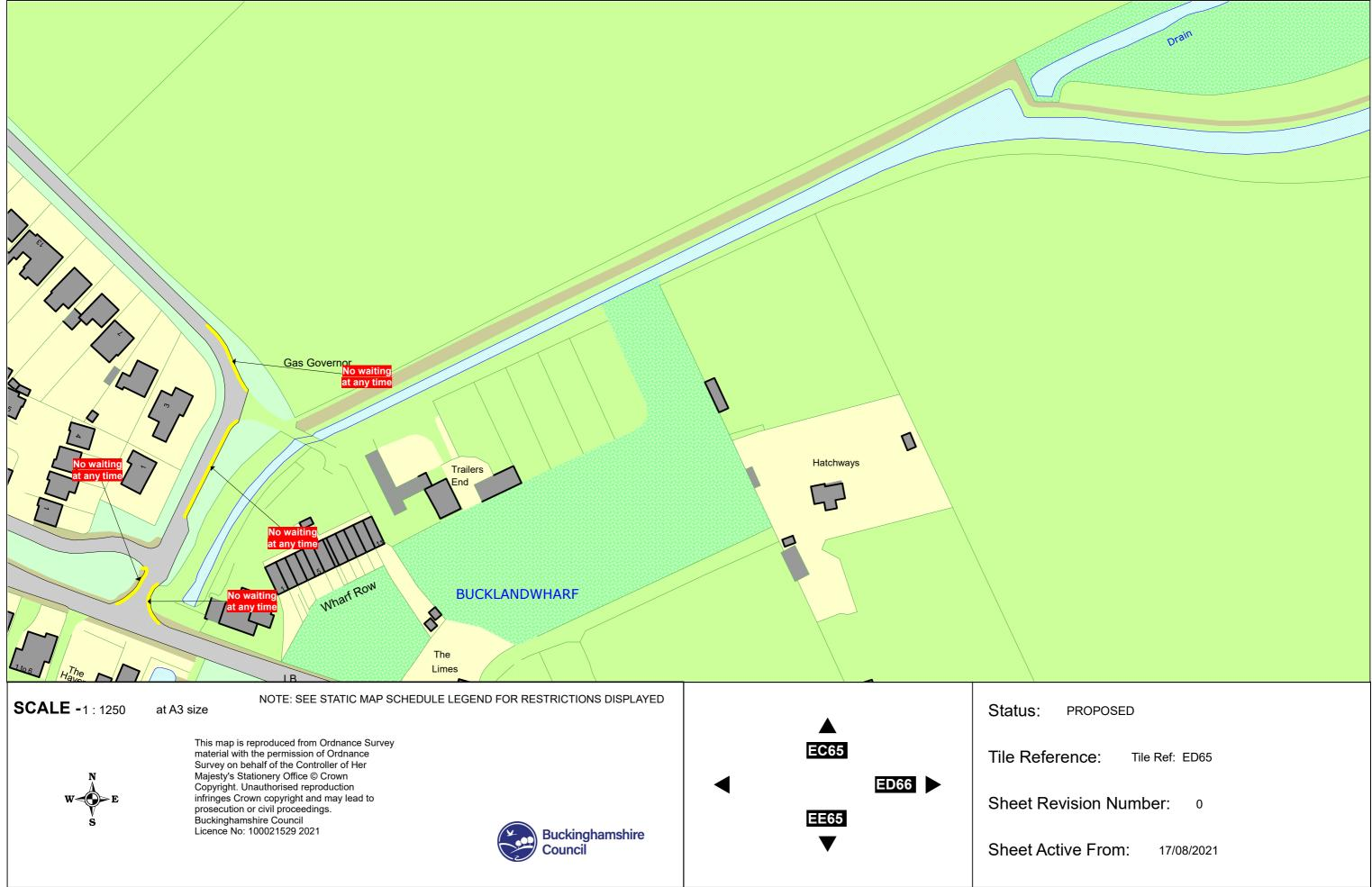




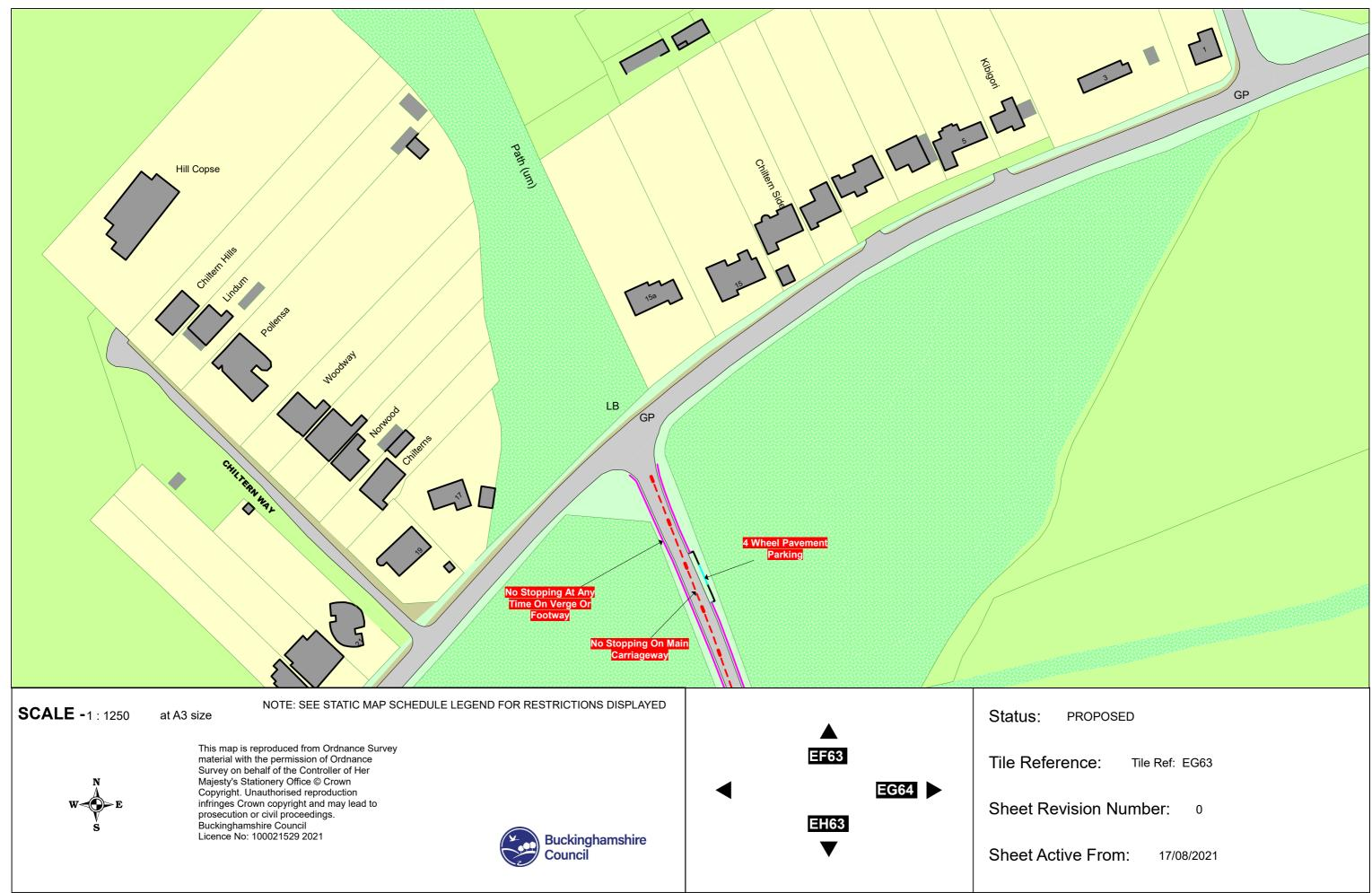


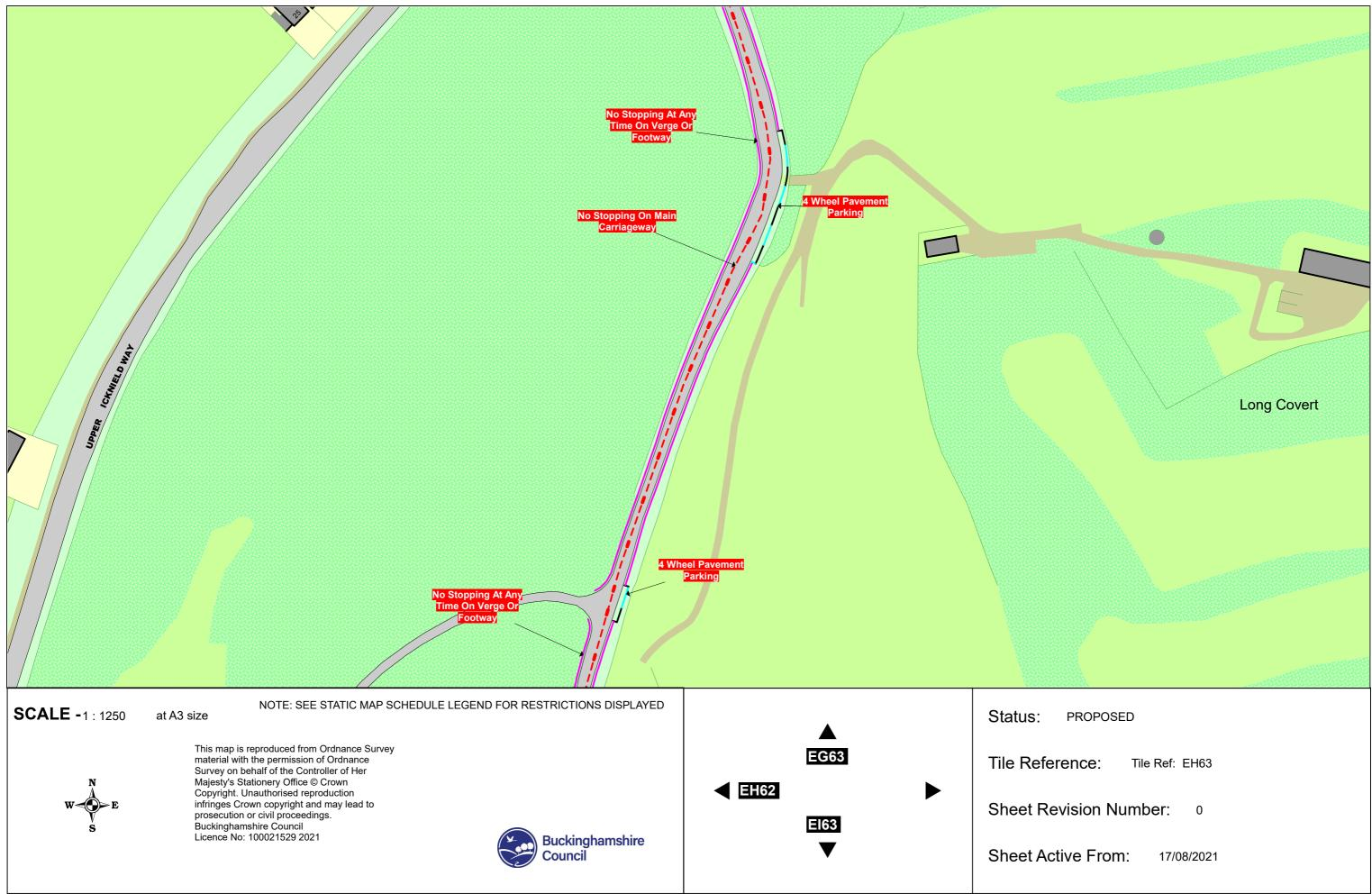


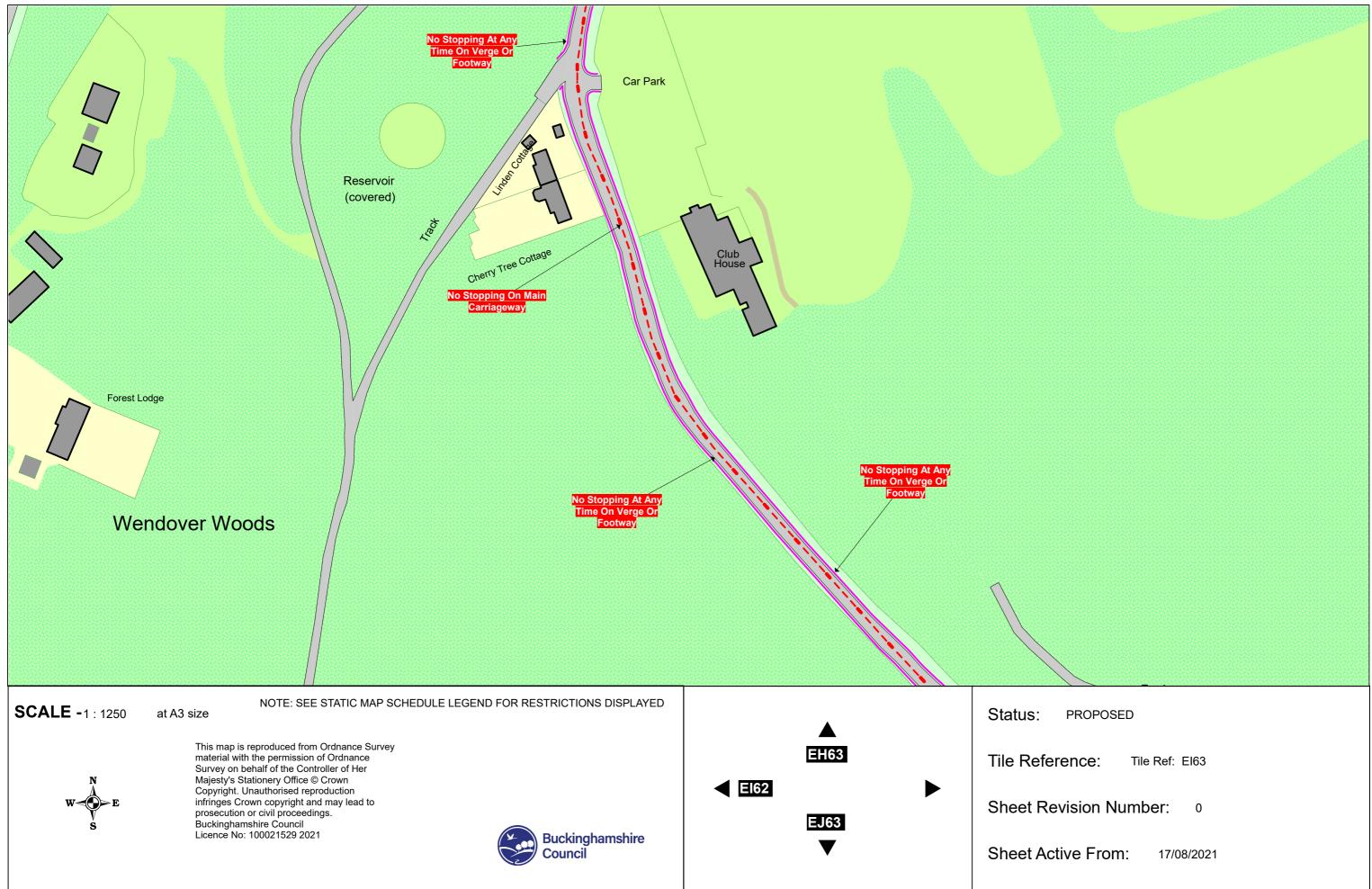


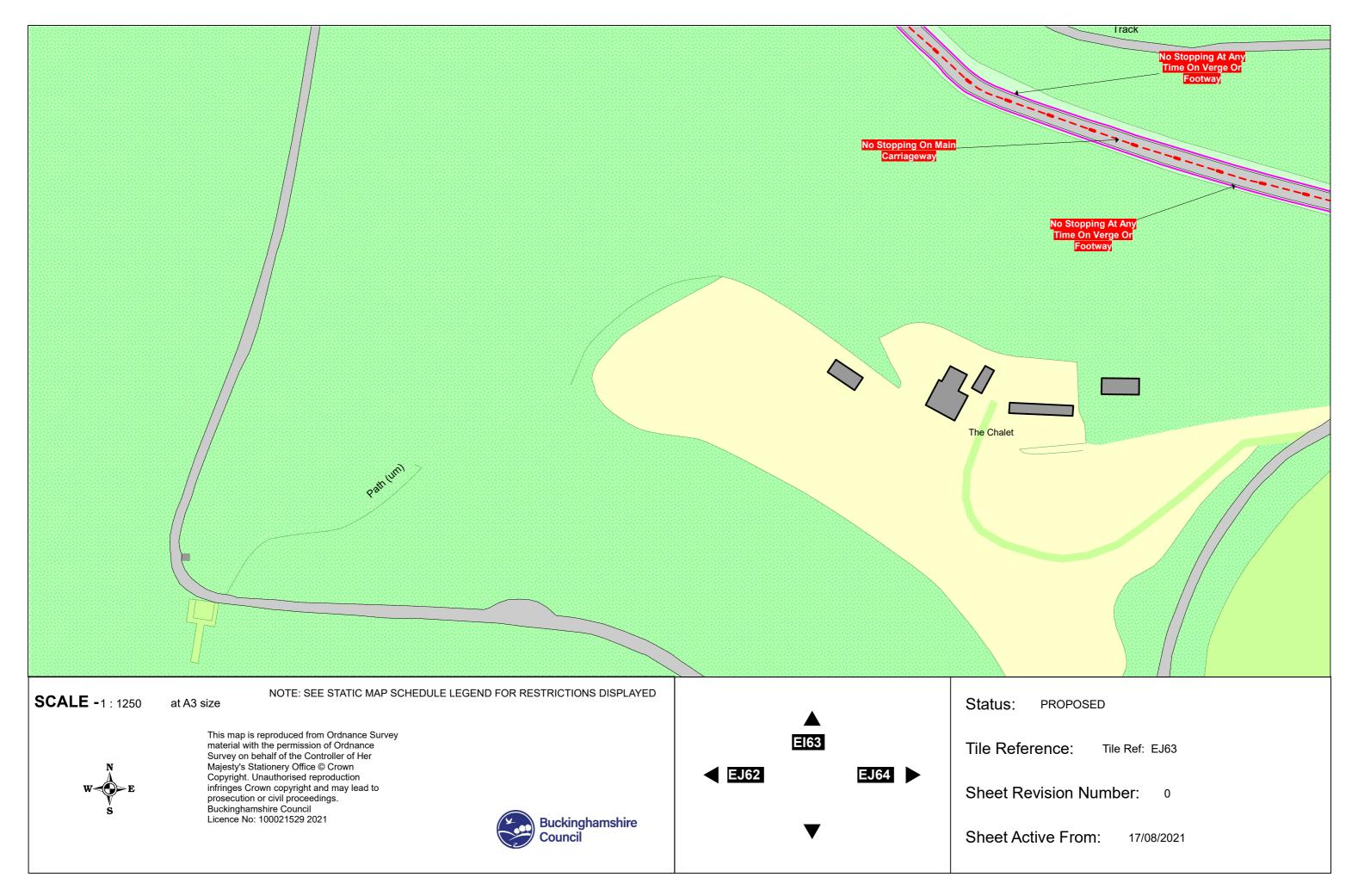


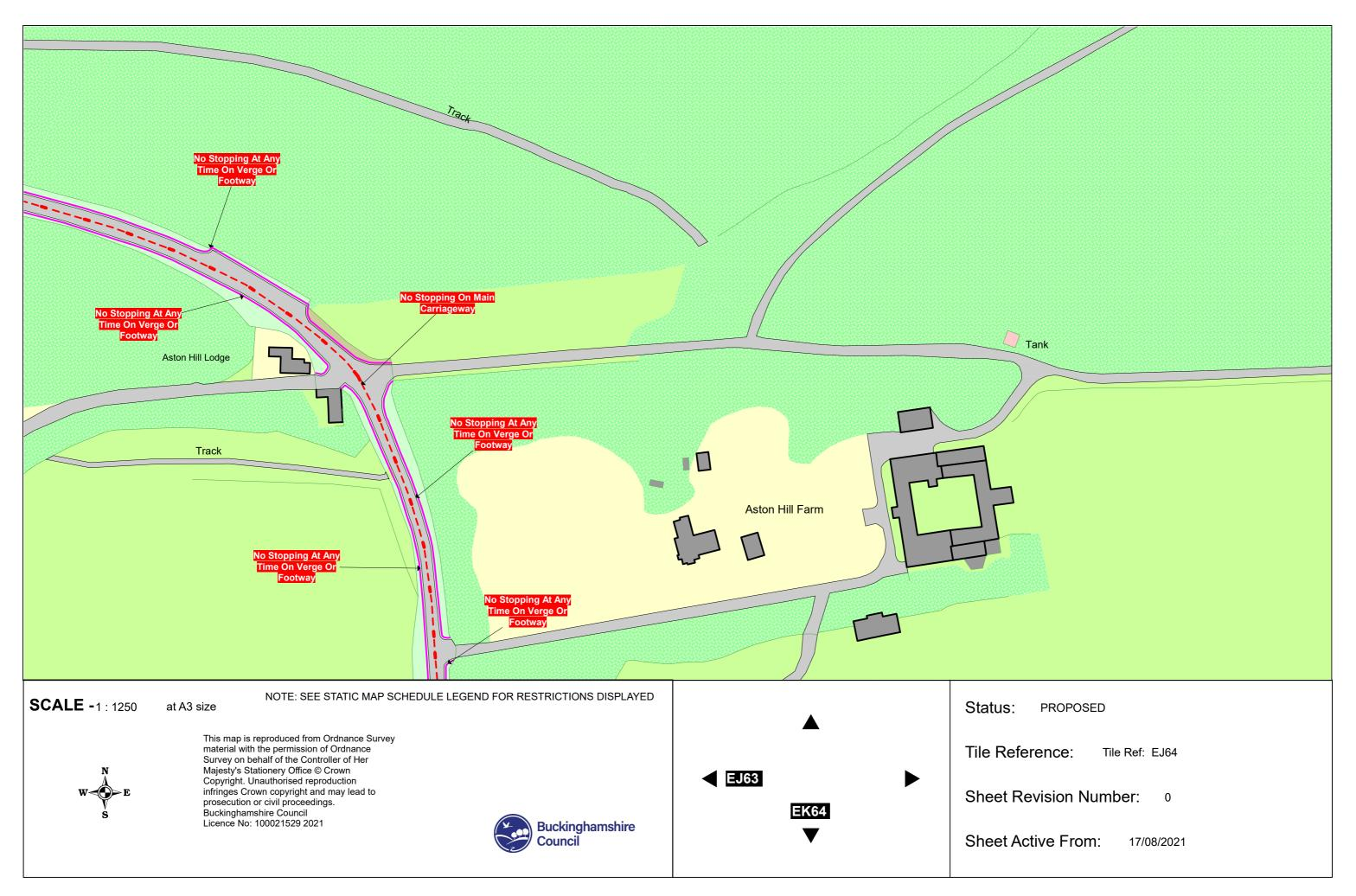


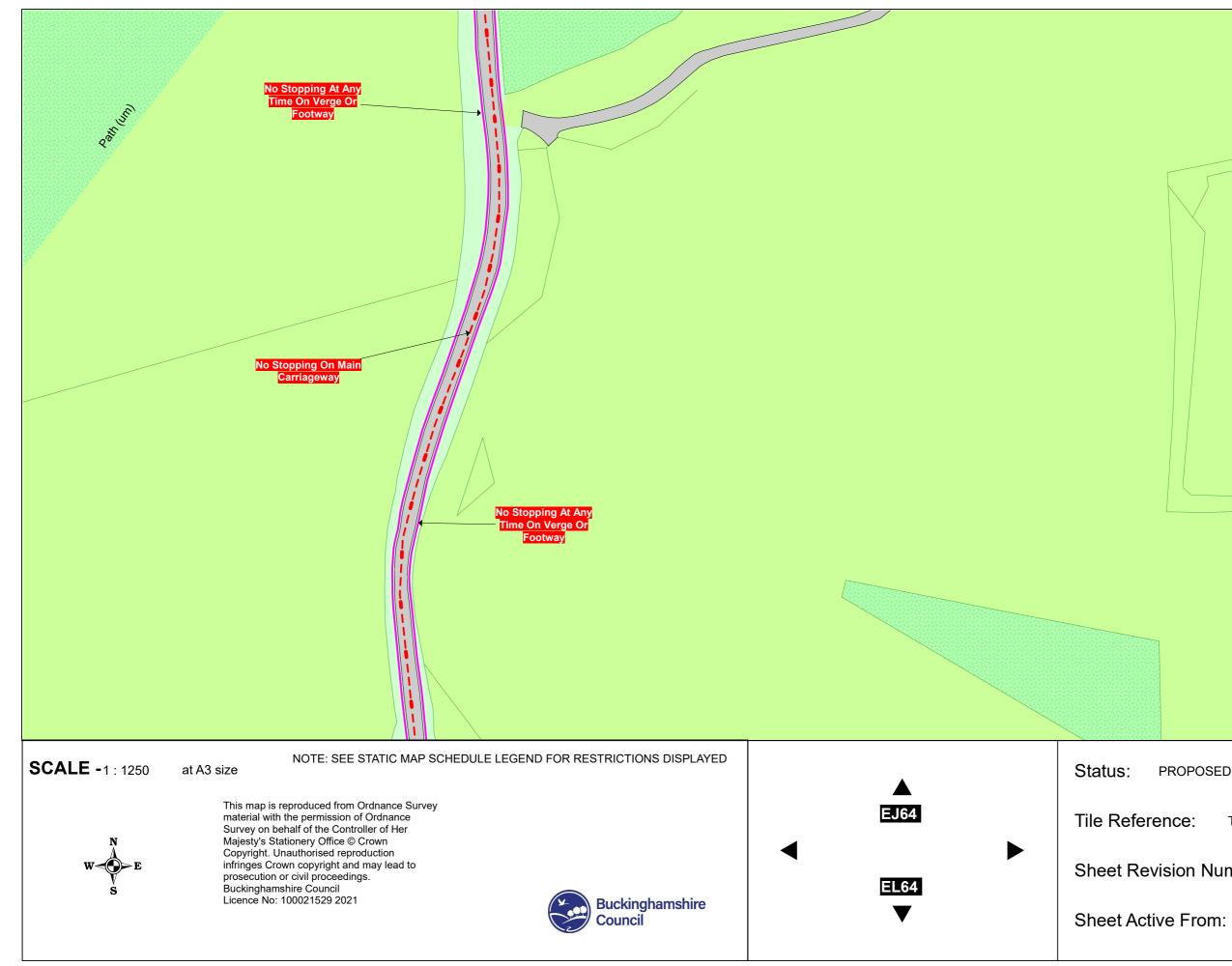













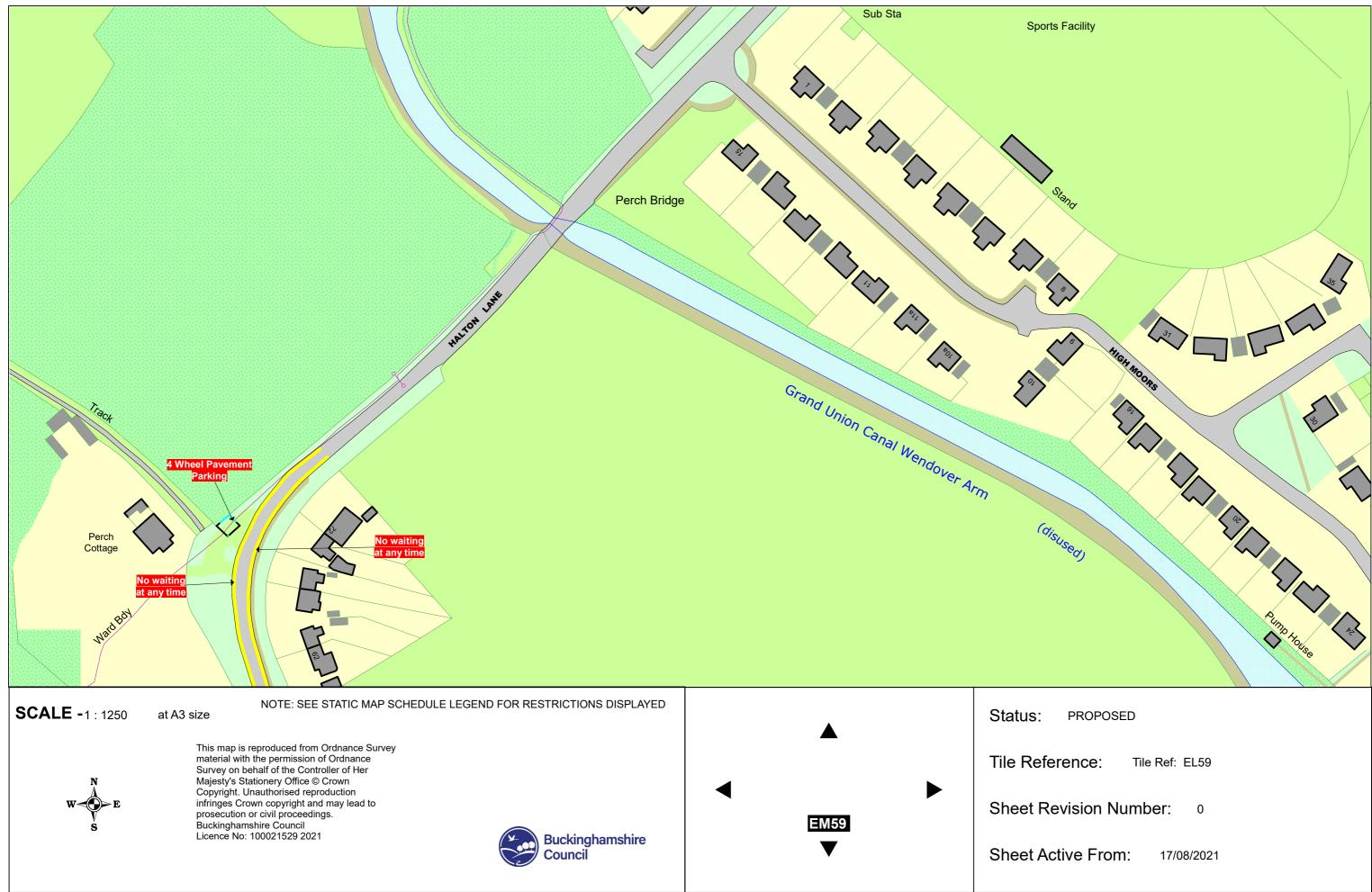


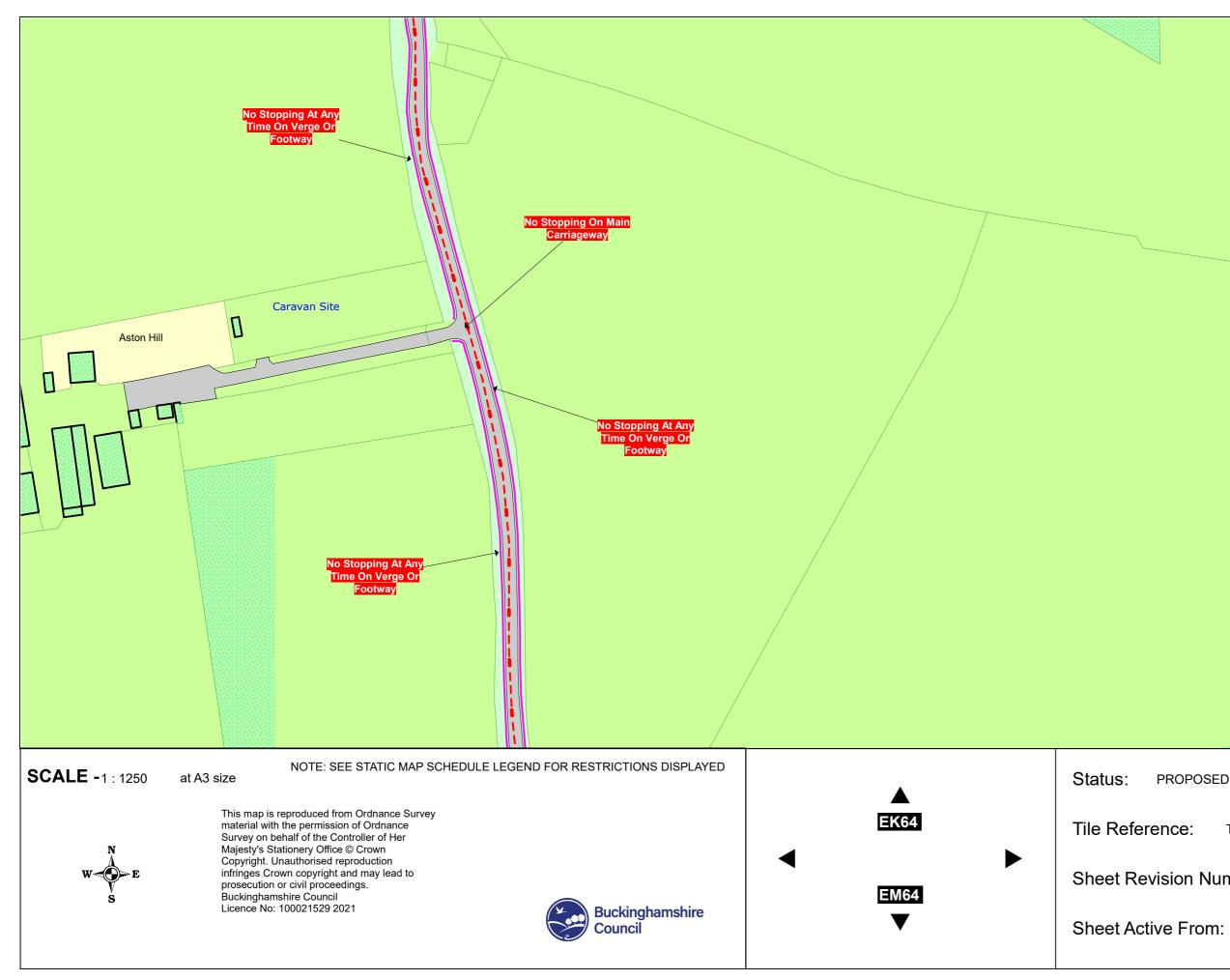
PROPOSED

Tile Ref: EK64

Sheet Revision Number: 0

17/08/2021





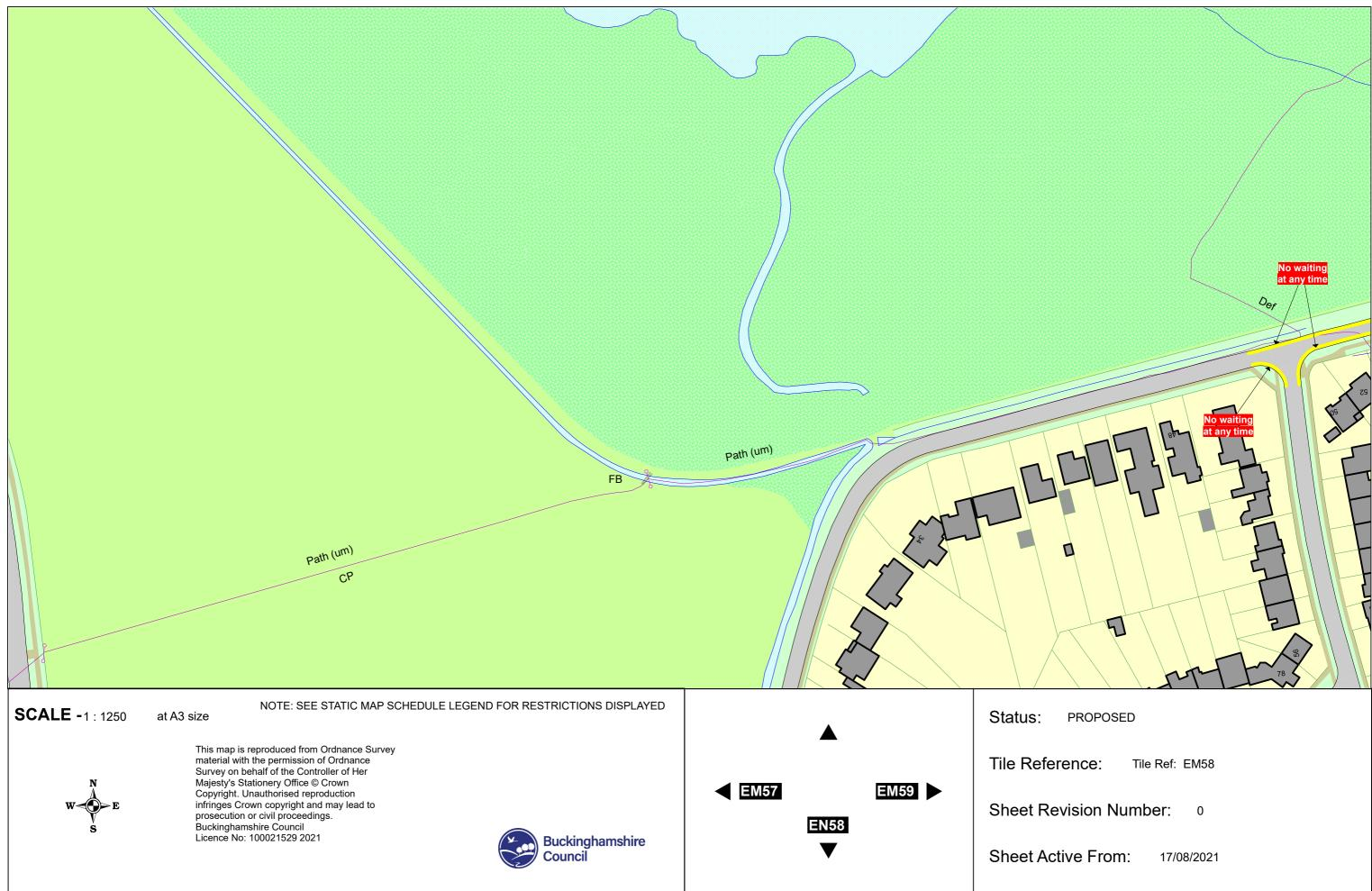


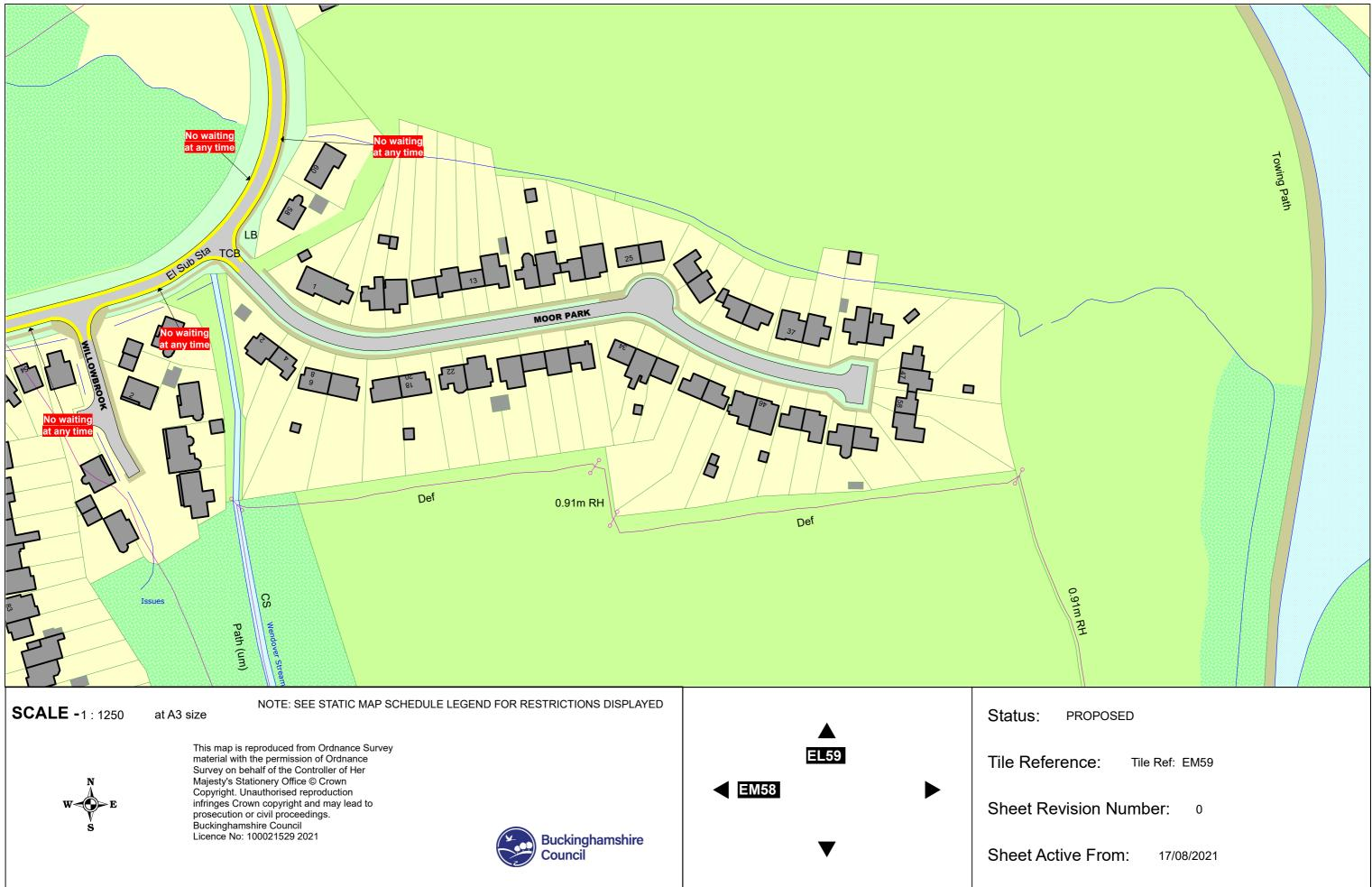
PROPOSED

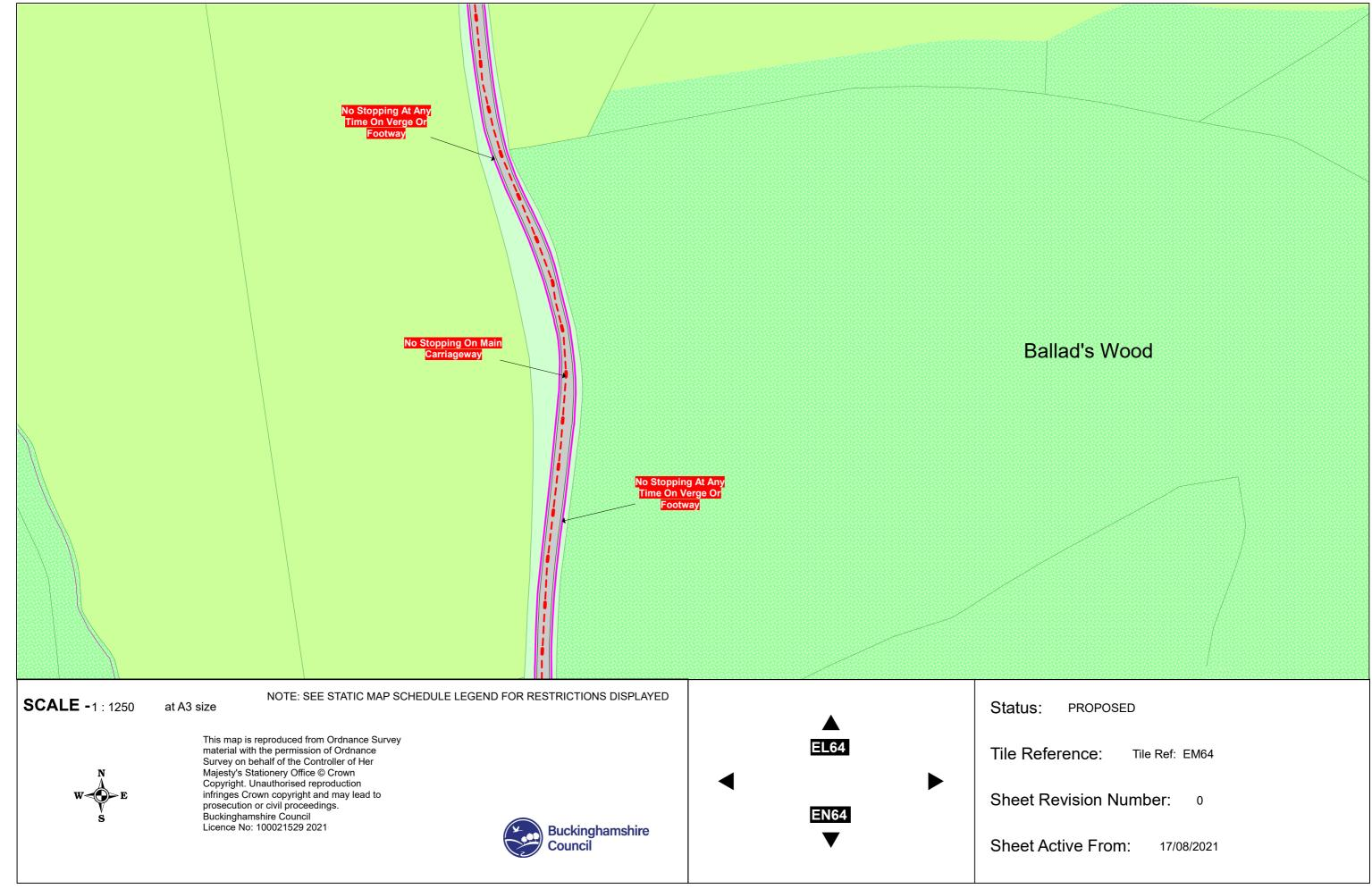
Tile Ref: EL64

Sheet Revision Number: 0


17/08/2021



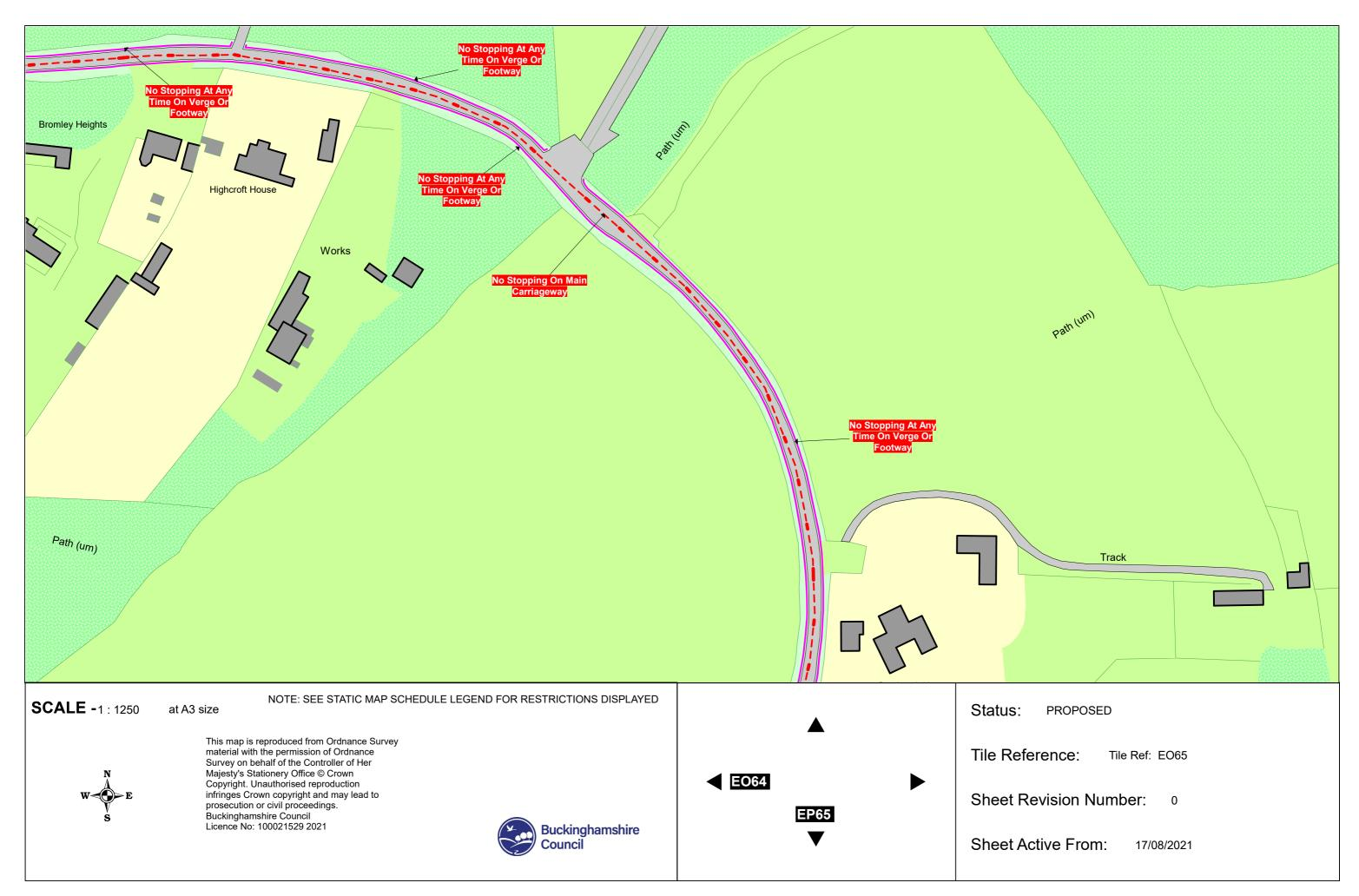


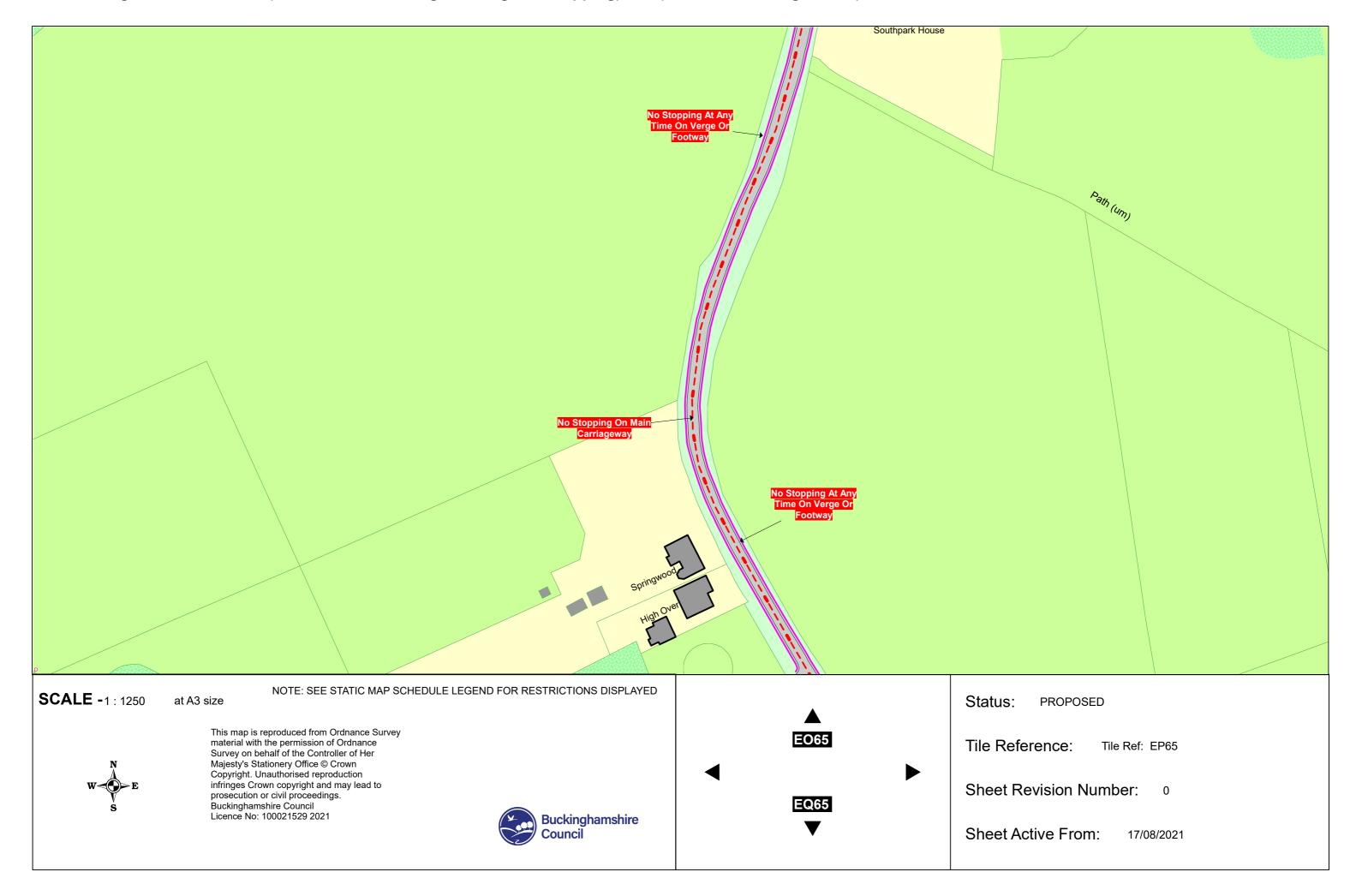


0.91m RH No Stopping At Any me On Verge Or Ward Bdy Tatnall's Wood Stopping On Path (um) High Meadows Farm e On Verge O NOTE: SEE STATIC MAP SCHEDULE LEGEND FOR RESTRICTIONS DISPLAYED **SCALE -**1 : 1250 at A3 size Status: PROPOSED This map is reproduced from Ordnance Survey EM64 material with the permission of Ordnance Tile Reference: Tile Ref: EN64 Survey on behalf of the Controller of Her Majesty's Stationery Office © Crown Copyright. Unauthorised reproduction infringes Crown copyright and may lead to prosecution or civil proceedings. Buckinghamshire Council Licence No: 100021529 2021 Sheet Revision Number: 0 EO64 Buckinghamshire ▼ Sheet Active From: Council 17/08/2021









Reservoir (covered) ne On Verge Or Path (um) No Stopping At a ime On Verge Or Det No Stopping At Any Time On Verge Or ootway Track NOTE: SEE STATIC MAP SCHEDULE LEGEND FOR RESTRICTIONS DISPLAYED **SCALE -**1 : 1250 at A3 size Status: This map is reproduced from Ordnance Survey EP65 material with the permission of Ordnance Tile Reference: Survey on behalf of the Controller of Her Majesty's Stationery Office © Crown Copyright. Unauthorised reproduction infringes Crown copyright and may lead to prosecution or civil proceedings. Buckinghamshire Council Licence No: 100021529 2021 ER65 Buckinghamshire ▼ Council



